



ALL THE AGENCIES INVOLVED: based on MoU

Memorandums of Understanding were signed with 10 state organizations listed below:

- ✓ Agency for Hydrometeorology;
- ✓ Department of Forecasting, Monitoring of Emergencies;
- ✓ Crisis Management Center;
- ✓ Department of Cadastre and Registration of Rights to Real Estate;
- ✓ State Design Institute for Land Management
 "Kyrgyzgiprozem";
- ✓ Kyrgyz Integrated Hydrogeological Expedition;
- ✓ Department of Development of Drinking Water Supply and Sanitation;
- ✓ Department of forestry under the State Agency for Environmental Protection and Forestry of the Kyrgyz Republic;
- ✓ Central Asian Institute of Applied Earth Research;
- ✓ The SDC Water Accounting Project.

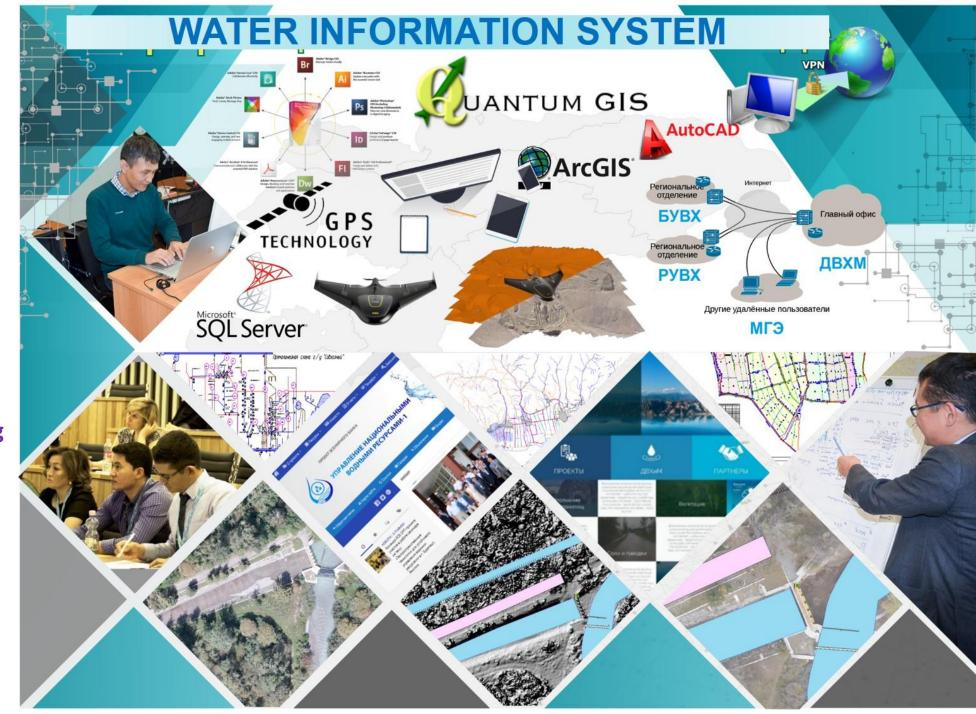
WATER MANAGED BY 4 MAIN AGENCIES AND OTHER PARTNERS





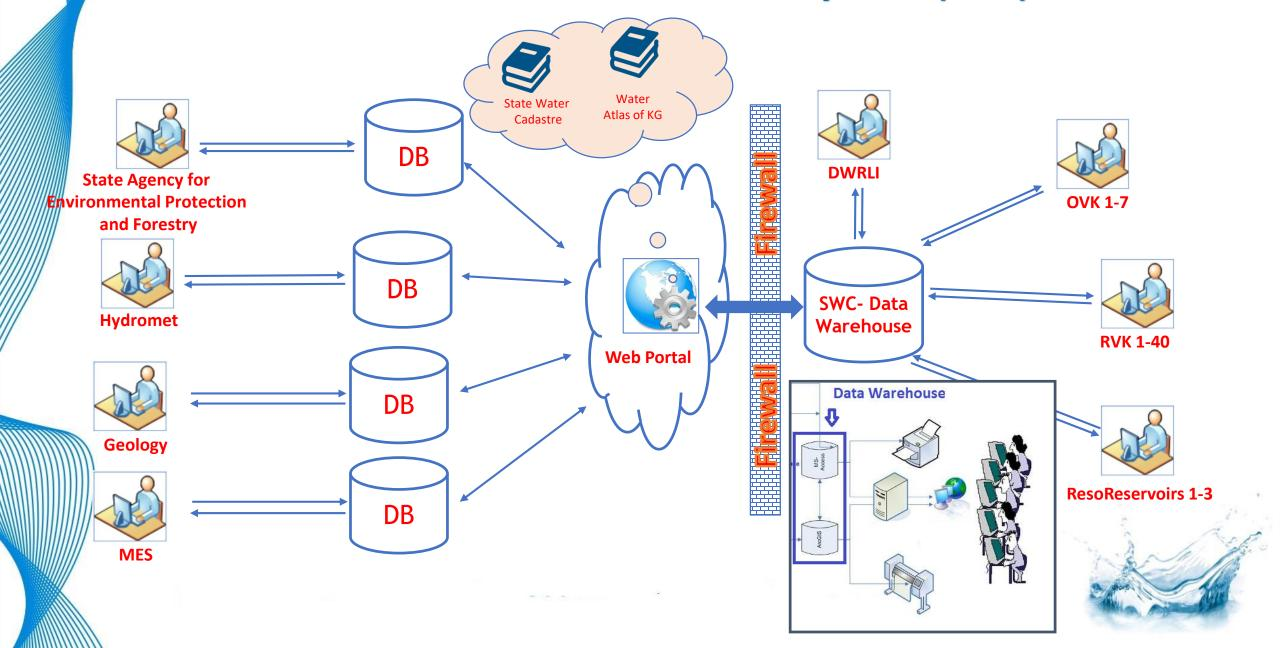


http://nwrmp.water.gov.kg

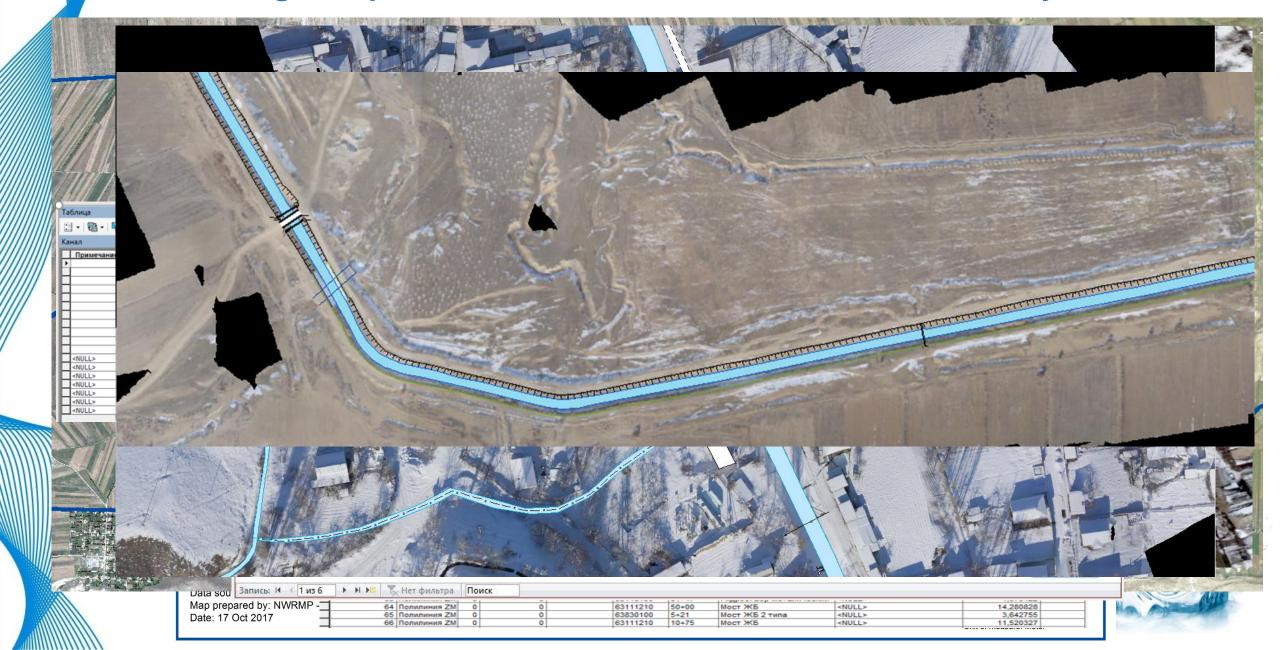


DIGITAL INFORMATION NETWORK lenovo 24 U VPN L2 SERVER 1 U TEVEKOW DATABASE-SERVER WEB-SERVER **GIS-SERVER** CISCO Маршрутизатор Windows 2 U KASPERSKYS Серверный шкаф ДВХиМ Modem VPN L2 Windows 10 Джалал-Абад Чуй БУВХ Талас БУВХ СЕРВЕР Приложений СЕРВЕР Баз Данных Интернет LAN **VPN** Фаерволл CISCO 2921 СЕРВЕР Управления ГИС-Сервер CEPBEP VPN WEB-Сервер Департамент Иссык-Куль обл Входящие CEPBEP IMOMO Чуй обл. Исходящие **VPN** Джалал-Абад обл. БУВХ, РУВХ, МГЭ и водохранилищи Ош обл. Данные Баткен обл. МГЭ Документы

Structure of Water Information System (WIS)



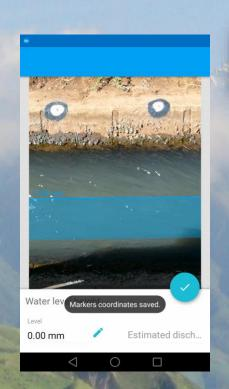
Digital Spatial Data for Off-Farm canal "Komsomolsky"

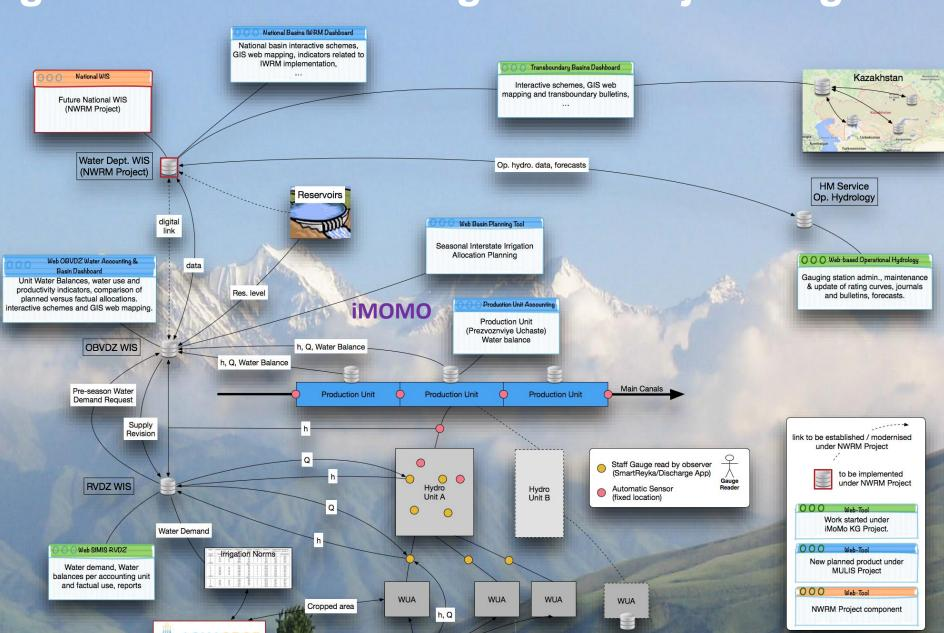


The Digital Revolution in Irrigation has just begun

iMoMo Collaboration with SDC, FAO, World Bank, IFPRI, GIZ









Project "Water Accountability in Transboundary Chu-Talas River Basins" **IOWater activities and outputs**

CLOSE INFO

You are here: Home

Home

Chu Local Scheme

Chu Local Schemes in KG

CHU Local Scheme OT1 - VBCHK

CHU Local Scheme OT2 - Shamsy

CHU Local Scheme OT3 - Kegety

CHU Local Scheme OT4 - Issyk-Ata

CHU Local Scheme OT5 - YUBCHK

CHU Local Scheme OT6 - First

Alamedyn

CHU Local Scheme OT07 - Ala-Archa

CHU Local Scheme OT08 - ZBCHK

CHU Local Scheme OT09 - Second

Alamedyn

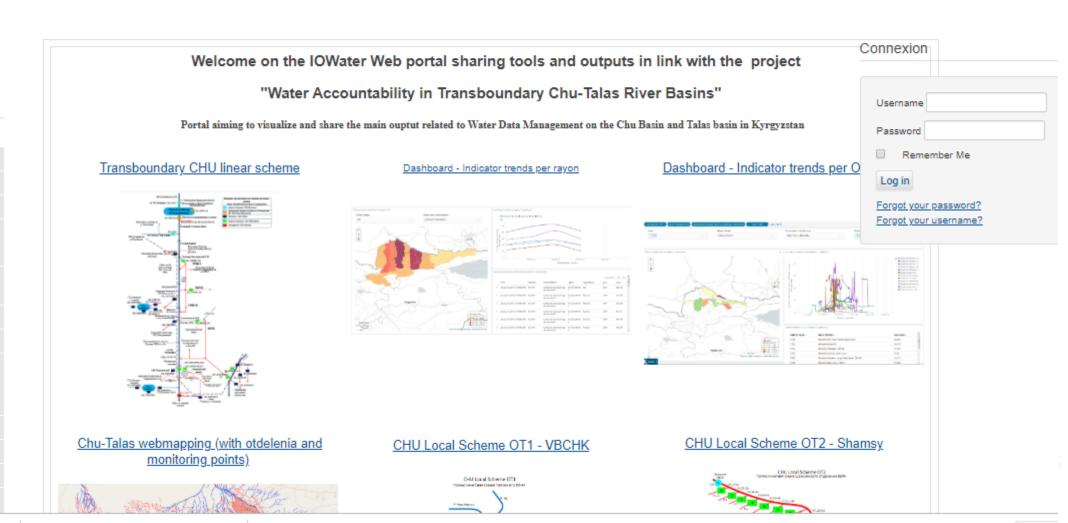
CHU Local Scheme OT10 - Kant

CHU Local Scheme OT11 - Sokuluk

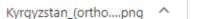
CHU Local Scheme OT12 - Ak-Suy

CHU Local Scheme OT13 - Karabalta

CHU Local Scheme OT14 - Chumysh



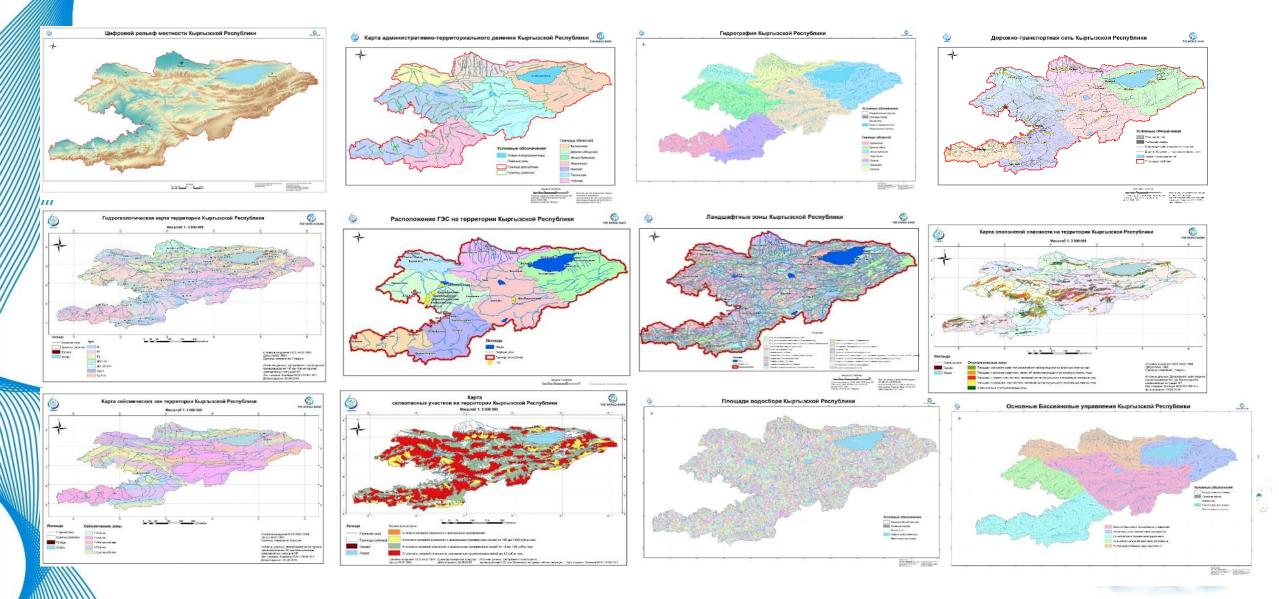






Пока

Examples of digital Maps



Norway project



Maps and Statistic for SDG



Component 1 - Statistics on the maps
Component 2 - Quality Control
Component 3 - Access to Registries
Linking for Better Quality

Component 4 - Geoportal and maps for sustainable development



Session#5 "Towards nationally integrated geospatial information management"

Conclusions:

- Status of country on data ecosystem for sustainable development is need to supported because implementation of WIS has improved but there is still a major task ahead.
- Good practice is MoU in the first step to start data sharing and use existing data but important elements is legal framework on NSDI in country.
- Big obstacle is lack of cooperation and coordination between main stakeholders, user of data and experts.
- Innovative technology/platform can be based on lessons learned on different projects as Geoportal or Geo Aapplications.



Thank you for your attention!